











Company Overview



- Bushskies Aerial Photography & Aerial Solutions are Namibian owned companies.
- We partner with the Namibian University of Science and Technology's Agriculture and Natural Resources Science Faculty, which provides the very best in Namibian expertise on Wildlife Management and Conservation Research.
- Bushskies Aerial Photography makes use of a Cessna C182 and Jabiru J430, all aerial photography is done in-house. The team from the Namibian University of Science and Technology conducts ground counts in parallel to the aerial census.
- Bushskies Aerial Photography specializes in aerial surveys of large game reserves and national parks, farmland, mining areas, engineering projects and municipal areas and has completed more than 70 diverse projects to date.
- The aircraft are stationed at Eros Airport keeping mobilization time and costs to a minimum.



Completed Projects: Game Counts



NAMIBIA

Greater Fish River Landscape:

- 1 million hectares (10,000 km²)
- Sciona Project which includes parts of Kaokoland, Skeleton Coast Park & Kunene River:
 - 1.5 million hectares (15,000 km²)
- Etosha Heights:
 - 45,000 hectares (450 km²)
- Namibian Coastline Wildlife Census:
 - 84,000 hectares (840 km²)
- Onguma Game Reserve:
 - 34,000 hectares (340 km²)

ANGOLA

- Iona National Park:
 - 1.5 million hectares (15,000 km²)
- Luiana-Luengue and Mavinga National Parks:
 - 9 million hectares (90,000 km²)
- Cameia National Park:
 - 1.2 million hectares (12,000 km²)

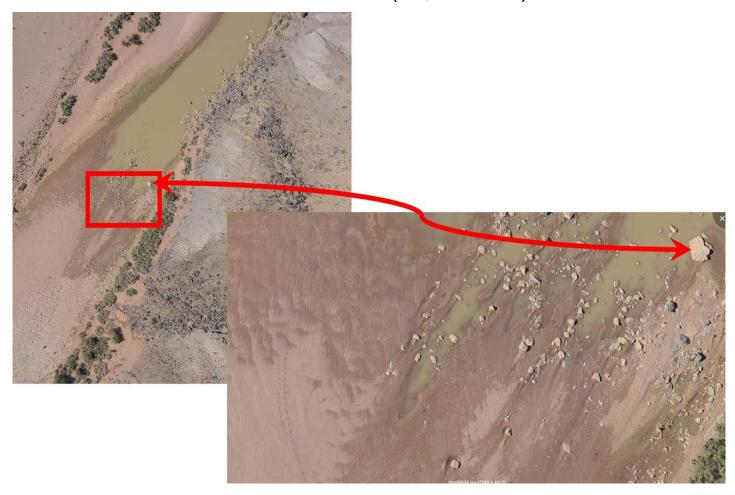
GHANA

- Mole National Park
 - 450,000 hectares (4,500 km²)





Greater Fish River Landscape: 1 million hectares (10,000 km²)








Sciona Project which includes Iona National Park in Angola and parts of Kaokoland and The Skeleton Coast Park: 3 million hectares (30,000 km²)







Etosha Heights: 45,000 hectares (450 km²)







Namibian Coastline Wildlife Census: 84,000 hectares (840 km²)







Onguma Game Reserve: 34,000 hectares (340 km²)








Iona National Park:

1.5 million hectares (15,000 km²)







Luiana-Luengue and Mavinga National Parks: 9 million hectares (90,000 km²)







Cameia National Park:

1.2 million hectares (12,000 km²)




www.bushskies.com





Mole National Park 450,000 hectares (4,500 km²)







Contact Us:

BUSHSKIES AERIAL PHOTOGRAPHY CC

Office: Tel: +264 62 500052



<u>Jaco van der Westhuizen</u> *Member*

Cell: +264 81 355 0859

E-mail: jacovdw@bushskies.com



<u>Johanco Steenkamp</u> *Member*

......

Cell: +264 81 436 0069

E-mail: johanco@bushskies.com



Christopher Brown

Member

E-mail: chris@bushskies.com



Morgan Hauptfleisch

Associate Professor: Nature

Conservation

Cell: +264 81 124 1365

E-mail: mhauptfleisch@nust.na



Xander Schoeman

Member

Cell: +264 81 124 6771

E-mail: xander@bushskies.com

www.nust.na

www.bushskies.com